A Study on Weighing the Critical Factors of Building a New Deep Seaport System: the Case of Lach Huyen, Vietnam

Le-Quoc Loi* · Sung-Hoon Park** · † Gi-Tae Yeo

*Master Course Student, Graduate School of Logistics, Incheon National University, Korea **Ph.D Candidate, Graduate School of Logistics, Incheon National University, Korea † Professor, Graduate School of Logistics, Incheon National University, Korea

Abstract: The aim of this study is to determine the critical factors and construction requirements for a new deep-water seaport system in the Lach Huyen area in northern Vietnam. In this study, the Analytic Hierarchical Process (AHP) method was used to evaluate the importance of the criteria and subcriteria. The results were as follows: the principal criterion "geographical location (0.151)" ranked as the most important criterion for building a new deep-water port system, which is affected by the subcriteria "direct sea route with mega-vessel" and "good liner connectivity index". The principal criterion "port competency (0.145)" ranked second; thus, it can be concluded that good competitiveness of a port' will provide many benefits to the port and the region. Regarding the implication, the established evaluation framework can be used for port construction to make a more reasonable judgment. In a future study, the scope of evaluation factors should be widened, involving participation of broader stakeholders, such as shipping companies, forwarders, and logistics companies.

Key words : deep seaport, large vessel, critical factors, analytic hierarchical process, Vietnam

1. Introduction

In the past 10 years, the seaport industry has grown rapidly and has played an important role in the global integration process of Vietnam. Located next to the South China Sea, on the maritime route from the Strait of Malacca to the Luzon strait and the Taiwan Strait(LaFond, 2020), Vietnam has an advantageous location to welcome ships with large capacity and tonnage, as a destination as well as for transshipment. But while the demand for freight transport increases with proximity to an important sea route, a lack of logistics facilities makes it difficult to accommodate large ships. impairing a country's competitiveness. Vietnam is a country with a long coastline, so it needs to exploit all of its natural advantages. Ability to accommodate large ships has many important implications for Vietnam's maritime industry and economy. Accommodating large ships and operating a container port in Hai Phong would be a milestone for Vietnam in the development of container shipping services. When mother ships with a tonnage of hundreds of thousands of tons can continuously call in Vietnam, it gives import-export businesses a great advantage in logistics costs. Previously,

export and import from Vietnam to EU and US usually transshipped by small vessel in some country like Malaysia and Singapore, and then connect to mother ship(Delegation of the European Union to Vietnam, 2019). However, when a mother ship can call at Hai Phong, cargo can be loaded and unloaded directly to and from the mother ship, which will go on to call at major ports on the east-west maritime routes. Direct transfers by mother ships can take advantage of the time to increase the volume of exports going on the same voyage to the port. When a seaport has the capacity to accommodate large ships and is located on the main routes, it has an opportunity to become a regional transshipment hub(Kavirathna et al., 2018), creating a reason for shipping lines to use seaports in Hai Phong as a link in the global shipping chain. If a new deep water seaport is built in Hai Phong, it can improve shipping efficiency as well as competitiveness in transshipment both nationally and internationally, especially in the northern provinces of Vietnam. To these ends, the government of Vietnam has developed basic plans to build the deep water seaport and has started construction of deep water seaport Lach Huyen. There have related called been studies(Buyukyazıcı, 2003; Hlali and Hammami, 2017;

^{*} Corresponding author, ktyeo@inu.ac.kr 032)835-8196

^{*} Lequocloi810@gmail.com 032)835-4590

^{**} psh427@inu.ac.kr 032)835-4590

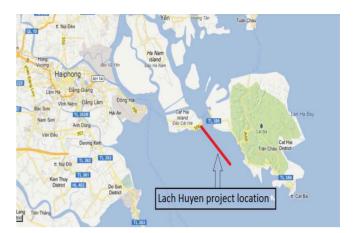
A Study on Weighing the Critical Factors of Building a New Deep Seaport System: the Case of Lach Huyen, Vietnam

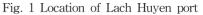
Talley, 2011; Tai and Hwang, 2005) that weigh critical factors in building a new deep seaport system, but there are many conflicting opinions on this issue. This study contributes to the debate by determining what the critical factors and their priorities are. The remainder of this paper is organized as follows: Part 2 introduces an overview of the seaport in the northern Vietnam. Part 3 presents a review of previous studies. Section 4 describes the methodology. A case study is presented in Section 5, and the conclusion is presented in Section 6.

2. The current situation of the seaports in the northern Vietnam

The north of Vietnam is gradually becoming a gateway to electronics, automation, and precision engineering. Samsung Corporation (Korea) has built a mobile phone manufacturing factory in this area. The Deep C industrial park near Lach Huven port attracts about 80% of Vietnamese and international companies. Nghi Son, Vietnam's second oil refinery, went into operation in mid-2018. Vietnam's exports to North America and Europe currently pass through Singapore or Hong Kong. Mitsui O.S.K. Lines, a Japanese shipping company, plans to open a direct service from Lach Huven to North America. Many companies have arranged facilities around Lach Huyen. Vingroup are building car factories in the nearby economic zone. The group plans to sell 100,000 to 200,000 vehicles by 2019 and export them to Southeast Asian countries. In the northern region of Vietnam, maritime cargo traffic volume reached 130 million tons in the year 2020. These figures will exceed the cargo handling capacity of both Hai Phong and Cai Lan ports (total capacity of 75 million tons) located in the northern region. There is an urgent need to boost the cargo handling capacity of ports located in the northern In addition, the highway region. system of Hai Phong-Hanoi, Hai Phong-Quang Ninh, Hanoi-Thai Nguyen, Hanoi-Lang Son has created a modern and smooth traffic network in the north, shortening the traffic time from the northern provinces to Dinh Vu Industrial (Dinh Vu-Cat Hai Economic Zone) and international ports. It can be seen that the Lach Huyen port cluster plays a particularly important role in Vietnam's seaport system.

Port of Hai Phong is a general port to cover the increasing demand for cargo loading and unloading by sea of provinces, cities, and industries in the northern key economic region, especially the economic triangle of





Hanoi-Hai Phong-Quang Ninh. In the long term, Lach Huyen Port is poised to attract a large share of international and regional transshipment.

Therefore, in order to meet the freight transport demand, the construction of a new deep-water port system in the north is necessary. The Lach Huyen area was chosen as the site because of its geographical location and many other factors as shown in Fig 1.

3. Literautre Review

Previously, researchers have studied and analyzed the importance of deep seaport systems. Tang and Zhan(2006) point out that the construction of an international shipping hub is one of the main goals of urban development. Their strategic goals were to build an international shipping hub, so a series of deep-water berths were already being built based on their report. Therefore, for the north in particular and Vietnam in general, the construction of a deep seaport is necessary for the optimal economic and urban development of the area.

AHP has attracted the interest of many researchers, mainly due to the mathematical features of the method and the fact that the data entry is fairly simple. Its simplicity is found in the pair-wise comparison of the alternatives according to specific criteria.

In recent years, there have been several studies on deep water ports using the Analytic Hierarchical Process (AHP) method(Zavadskas et al., 2015) and applied AHP to achieve criteria weights in a group decision problem. Their results bore on the need to meet economic needs by developing a deep seaport in the Klaipeda region. This issue involves a multitude of requirements and uncertain conditions that must be considered simultaneously. They presented their model as a form of decision support that can be exercised with regard to any particular port or similar site selection. Akbari et al.(2017) also used AHP to determine the importance of criteria when studying the logistics capabilities of offshore wind ports, namely physical characteristics, connectivity, and the layout of the port, in support of the installation and operation and maintenance phases of offshore wind projects. The AHP method was then applied in a case study as a decision-making tool to allow planners to assess the suitability of some ports for an offshore wind farm of in the U.K.'s North Sea. The results provided the present author with a model on which to base port selection based on calculated and graded indicators.

In Vietnam, both domestic and international trade has grown dramatically over the past fifteen years. The volume of goods through Vietnamese ports has therefore increased rapidly, but the port is currently operating beyond its maximum designed capacity. Congestion is one of the main problems, and expansion is not feasible due to the limited water depth of the river. In addition, maintenance costs are very high because of the huge amount of sediment in the channel. The forecast is that the port will no longer handle the expected throughput volume in the near future. The construction of seaports with modern infrastructure and synchronous information technology applications will help load and unload goods, quickly release ships, and improve the efficiency of seaport services.

The evaluation of infrastructure projects at major seaports often requires taking many aspects into account, including environmental, economic and social factors. Infrastructure projects face risks of budget constraints, increased competition for land, and environmental pressure. As there has been no comprehensive and complete study of deep-water ports around Hai Phong, this study examines the proposed development and its viability from a technical point of view.

4. Methodology

The AHP is one of the more widely used multi-attribute decision-making methods. To process alternatives, AHP uses a hierarchy or network to represent a decision and then develops preferences for alternatives across the entire system based on the decision maker's judgment. AHP analysis is usually performed with a small group of experts who are able to perform pair comparisons of decision criteria(Pynnonen, 2006). The purpose of this paper is to determine the critical factors and construction requirements and weigh the importance of factors for a new deep-water seaport system in the Lach Huyen area in northern Vietnam. This problem consisted of multi-criteria decision-making model, and this paper proposes the AHP to solve this problem (Yeo and Song, 2003; Zavadskas et al., 2015; Akbari et al., 2017)

This study used this method in both subjective and objective evaluation criteria (quantitative and qualitative). It obtained a ranking order of the alternatives and their relative positions measured on a scale(Ko, 1980; Sule, 2001).

AHP includes 4 steps as follows: The first step is to establish a hierarchy of decisions by dividing decision problems into a hierarchy, in which the hierarchy consists of interrelated decision factors.

The second step is a pairwise comparison in which a pairwise comparison of the determinants receive input. If the hierarchy consists of n comparative elements, then n(n-1)/2 comparisons are required. In studies using basic analytical hierarchy, a nine-point scale is used.

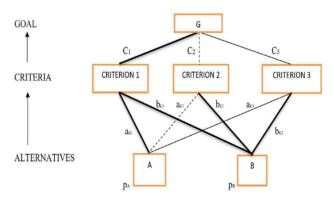


Fig. 2 A conceptual hierarchical model

In order to get the criteria weights, the calculation processes are as follows(Yeo and Song, 2003).

With *n* being the number of criteria and the criteria being $A_1, ..., A_n$ and their original weights $W_1, ..., W_n$ the relative comparative value of the weight of A_i and A_j , a_{ij} satisfies the formula

$$a_{ij}\frac{W_i}{W_j} \tag{1}$$

The constitution of a comparison matrix A is shown in Equation (2), by use of a_{ij} mentioned above.

A Study on Weighing the Critical Factors of Building a New Deep Seaport System: the Case of Lach Huyen, Vietnam

$$A = \frac{\frac{W1}{W1}}{\frac{W2}{W2}}, \dots \frac{W1}{Wn}$$
(2)
$$A = \frac{\frac{W2}{W1}}{\frac{W2}{W2}}, \dots \frac{W2}{Wn}$$

When
$$\frac{Wn}{W1} \frac{Wn}{W2}, \dots \frac{Wn}{Wn}$$
 this comparison matrix
$$A \quad \text{is} \quad \frac{Wn}{W1} \frac{Wn}{W2}, \dots \frac{Wn}{Wn}$$
 multiplied by the vector
of weights (W), vector $\mathbf{n} \cdot \mathbf{w}$ is obtained. That is,

$$A \cdot W = n \cdot W \tag{3}$$

To express (2) in detail. then, we have :

$$\frac{W_1}{W_1} \frac{W_1}{W_2}, \dots \frac{W_1}{W_n} \left[\begin{array}{c} W_1 \\ W_2 \\ W_n \end{array} \right] \left[\begin{array}{c} W_1 \\ W_2 \\ W_2 \\ W_n \\$$

In step 3, one uses the eigenvalue method to estimate the relative weights of the decision elements.

$$(A - n \cdot I) \cdot W = 0 \tag{5}$$

In the AHP method, the Consistency Ratio (CR) is calculated to measure the consistency of the criteria compared with large samples of a completely random criterion. If the CR is less than or equal to 0.1, the survey will be accepted. If the CR is greater than 0.1, the analytical criteria are not valid and must be rerun(Coyle, 2004).

One can check for consistency by measuring the CR with the help of the method-related Consistency Index (CI),

$$CI = \frac{\lambda_{\max} - n}{n - 1} \tag{6}$$

where λ_{\max} is the maximal eigenvalue and n is the matrix size.

The consistency ratio, the ratio of CI and RI, is given by :

$$CR = CI/RI \tag{7}$$

In the final step, one aggregates the relative weights of decision elements to arrive at a set of ratings for the decision alternatives.

5. Case Study

The evaluation criteria were selected from previous research as shown in Table 1 and confirmed by in-depth

interview of the experts who have been working for Port of Hai Phong (Kumar et al., 2017). The evaluation structure was consisted of 8 principal criteria and 23 detailed criteria.

Table 1 Evaluation criteria

Principal criteria	References cited
Port cost (PC)	Yeo and Song (2003); Bagociu et al. (2013); Zavadskas et al. (2015); Kannika et al. (2019)
Connection (CO)	Yeo and Song (2003); Tran (2011); Zavadskas et al. (2015); Bagociu et al. (2013); Akbari et al. (2017); Panigrahi and Pradhan (2012)
Environmental issue (EI)	Bagociu et al. (2013); Zavadskas et al. (2015); Kannika et al. (2019)
Navigation issue (NI)	Yeo and Song (2003); Chou (2007); Tran (2011); Akbari et al. (2017)
Port cluster and shape(PCS)	Chou (2007); Tran (2011); Zavadskas et al. (2015); Shi et al. (2020)
Geographical location(GL)	Yeo and Song (2003); Chou (2007); Panigrahi and Pradhan (2012)
Ability of cooperation between related parties(AC)	Chou (2007); Bagociu et al. (2013); Kannika et al. (2019); Lin and Wang (2019)
Port competence (PC)	Yeo and Song (2003); Bagociu et al. (2013); Panigrahi and Pradhan (2012): Lin and Wang (2019)

The questionnaires were distributed and conducted from August 8, 2020 to August 24, 2020. Experts were selected from a logistics company, shipping agents and port staffs in Hai Phong city. The participants had 2 to 15 years' experience in the relevant field and therefore could give comprehensive insights into the construction of a new deep-water port system in the Lach Huyen area. 150 questionnaires have been sent, 60 have been collected, and the response rate is 40%.

Table 2 Working years of respondents

Working years	Number of		
	respondents		
Less than 5 years	11 (18%)		
6 to 10 years	30 (50%)		

11 to 15 years	19 (32%)
Total Respondents	60 (100%)

The first step in establishing the AHP model is to define the criteria that will be used. Expert Choice 11.5 software was used to calculate the principal criteria and sub-criteria. The table 3 below shows the weight results and the priorities assigned to the criteria and sub-criteria.

Table 3	Priority	and	weights	of	principal	criteria
---------	----------	-----	---------	----	-----------	----------

Principal criteria	Weights	Priority
Port cost (PC)	0.137	3
Connection (CO)	0.127	4
Environmental issue (EI)	0.080	8
Navigation issue (NI)	0.118	7
Port cluster and shape(PCS)	0.122	5
Geographical location(GL)	0.151	1
Ability of cooperation between related parties(AC)	0.119	6
Port competence (PC)	0.145	2

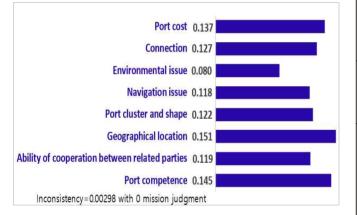


Fig. 3 Weight of principal criteria

The degree of consistency of all criteria (CI) was 0.00298 and the Consistency Ratio(CR) was 0.00211. As this is less than the critical value of 0.1, it confirms that the questionnaire was effective and the results were consistent.

Table 4 P	riority and	l weights	of	sub-criteria
-----------	-------------	-----------	----	--------------

Principal Criteria	Sub-Criteria	Weights	Priority
	Yearly cost of dredging	0.036	16
(PC)	Cost of facility and equipment	0.055	4
	Construction cost	0.051	5

(CO)	Accessibility from inland locations to container terminal by multimodal transport	0.049	8
	Accessibility to terminals by vehicles from outside the port	0.051	6
	Accessibility to ICD or distribution centers	0.05	7
(EI)	Conservation of the natural sand beach and mitigation of negative effect on ecosystem	0.032	20
	Investment in nonzero CO2 energy for cargo handling equipment at port	0.022	23
(NI)	Ability of navigational conditions for safe berthing, anchoring, maneuvering of mega vessel at turning basin	0.047	11
(INI)	Convenience of salvage operation	0.034	17
	Hazards and extreme weather conditions	0.037	15
	Attractiveness to port-related industries	0.041	14
(PCS)	Ability to locate logistics centers and value added facilities adjacent to port	0.049	9
	Efficiency of land use and expansion	0.034	18
	Location close to estuary	0.031	21
(07)	Good liner connectivity index	0.034	19
(GL)	Direct sea route with mega-vessel	0.061	1
(AC)	Corporation between port operator and shipping line, shipper, logistics service provider	0.047	12
	Greenfield project	0.028	22
	Public private partnership (PPP), BOT, BT	0.047	13
(PC)	Competitiveness with other seaports in the South China Sea	0.058	2
	Competitiveness with other local seaports	0.057	3
	Intra-port competition (competitiveness between other terminal operators in port area)	0.049	10

Of the results summarized in Table 4, "Geographical location" (0.151) ranked as the most important criterion, affected by additional sub-criteria "direct sea route with mega vessel" and "good liner connectivity index" In the total ranking of 23 sub-criteria, the sub-criterion "direct

sea route with mega-vessel" (0.061) was judged the most important.

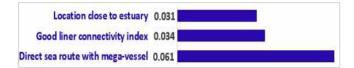


Fig. 4 Weight of sub criteria "geographical location"

The principal criterion "port competence" (0.145) ranked in the next position. It was composed of sub-criteria such as "competitiveness with other seaports in the South China Sea," (0.058) "competitiveness with other local seaports" (0.057) and "intra-port competition" (0.049). Thus we can conclude that port competence is still one of the most important considerations for building a deep water seaport, while the criteria "port cost" (0.137), "connection" (0.127) and "port cluster and shape" (0.122) followed behind.

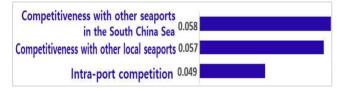


Fig. 5 Weights of sub criteria "port competence"

6. Conclusion

Priority and weights of the evaluation criteria were calculated using the AHP using the Expert Choice software.

The results were as follows. The principal criterion "geographical location" (0.151) was ranked as the most important criterion for building a new deep-water port system, which is affected by the sub-criteria "direct sea route with mega vessel" and "good liner connectivity index." As mentioned above, a lot of logistical cost can be saved through the construction of a new deep-water port system in the Lach Huyen area when it is connected to routes with large ships. Moreover, as the principal criterion "port competency" (0.145) ranked second, we can conclude that having good competitiveness will bring many benefits to the port and the region. Therefore, it is necessary to improve the competitiveness of seaports with ports in the South China Sea, and throughout the country.

The originality of the paper is that the main factors of a new port construction have been clearly identified through analysis and it will help decision-makers choose the best criteria know as examine the advantage and disadvantage of other criteria.

The results give some implications for both the port industry and academics. Regarding industrial implications, port-related stakeholders can benefit from this paper in the following ways. (1) As "direct sea route with mega-vessel" is ranked as the most important criterion, followed by "competitiveness with other seaports in the South China Sea." It is clear that saving logistics costs and enhancing port competitiveness with other ports in the same high seas are always essential to consider. (2) In addition, highly regarded criteria such as geographic location and port capacity or port cost should be taken into account. (3) The established evaluation framework can be used for to make sound judgments in port construction. For academics: (1) the factor structure of construction of a new deep-water seaport system in Lach Huven area Vietnam is established; (2) a calculation process using priorities of critical factors using AHP is suggested.

In considering critical factors in construction of a new deep-water seaport system and their priorities, this paper may serve as a stepping-stone. Some factors have yet to be considered, such as a ship's automation and digitalization. Also, only port-related stakeholders participated in the questionnaire process. In the future, the evaluation factors should be broadened and other stakeholders such as shipping companies, forwarders, and logistics companies should be added as respondents. In addition, the respondents may have difficulties to reply the AHP questionnaires which consisted of n(n-1)/2 questions. This causes the inconsistency of answer. This weakness of AHP will be improved using more advanced methodology.

Acknowledgements

This research was supported by the 4th Educational Training Program for the Shipping, Port and Logistics from the Ministry of Oceans and Fisheries.

References

- Akbari, N., Irawan, C. A., Jones, D. F. and Menachof, D.(2017), "A multi-criteria port suitability assessment for developments in the offshore wind industry", Renewable Energy, Vol. 102, pp. 118–133.
- [2] Bagociu, V., Zavadska, K. E. and Turski, Z.(2013), "Multi-Criteria Selection of a Deep-Water Port in

Klaipeda", Procedia Engineering, Vol. 57, pp. 144-148.

- [3] Buyukyazıcı, M. and Sucu, M.(2003), "The analytic hierarchy and analytic network processes", Hacettepe Journal of Mathematics and Statistics, Vol. 32, pp. 65–73.
- [4] Chou, C. C.(2007), "A fuzzy MCDM method for solving marine transshipment container port selection problems", Applied Mathematics and Computation, Vol. 186, pp. 435–444.
- [5] Coyle, G.(2004), The analytic hierarchy process(AHP). Practical strategy: Structured tools and techniques, pp. 1–11.
- [6] Delegation of the European Union to Vietnam(2019), Guide to the EU-Vietnam Trade and Investment Agreements. Hanoi : Delegation of the European Union to Vietnam, https://trade.ec.europa.eu/doclib/docs/2016/ june/ tradoc_154622.pdf
- [7] Hlali, A. and Hammami, S.(2017), "Seaport concept and services characteristics: Theoretical test", The Open Transportation Journal, Vol. 11, No. 1.
- [8] Kannika, N., Tan, K. U. and Pawar, K.(2019), " Enhancing the Competitiveness of Container Seaports through Sustainability: A Case Study of Thailand", Procedia Manufacturing, Vol. 39, pp. 1587–1596.
- [9] Kavirathna, C., Kawasaki, T., Hanaoka, S. and Matsuda, T.(2018), "Transshipment hub port selection criteria by shipping lines: the case of hub ports around the bay of Bengal", Journal of Shipping and Trade, Vol. 3, No. 1, pp. 1–25.
- [10] Ko, J.(1980), "Solving a distribution facility location problem using an analytic hierarchy process approach. situations", (Zahedi, 1996), 1988, 1996.
- [11] Kumar, D., Rahman, Z. and Chan, F.(2017), A fuzzy AHP and fuzzy multi-objective linear programming model for order allocation in a sustainable supply chain: A case study, International Journal of Computer Integrated Manufacturing Vol. 30, No. 6, pp. 535–551.
- [12] LaFond, E. C.(2020), South China Sea, https://www.britannica.com/place/South-China-Sea /Economic-aspects
- [13] Lin, Y. and Wang, X.(2019), "Port selection based on customer questionnaire: a case study of German port selection", European Transport Research Review, Vol. 11, pp. 2–13.
- [14] Panigrahi, J. K, and Pradhan, A.(2012), "Competitive maritime policies and strategic dimensions for commercial seaports in India", Ocean & Coastal

Management, Vol. 62, pp. 54-67.

- [15] Pham, T. T. X. and Vu, H. N.(2019), "Network of ICD Port and Transportation in Vietnam", World Wide Journal of Multidisciplinary Research and Development, Vol. 5, No. 7, pp. 46–50.
- [16] Pynnonen, M. and Hallikas, J.(2006), "Building a customer value model in mobile communication business. In Proceedings of ICEB+ eBRF Conference: Frontiers of e-Business Research.
- [17] Shi, X., Jiang, H., Li, H. and Wang, Y.(2020), "Upgrading port-originated maritime clusters: Insights from Shanghai's experience", Transport Policy, Vol. 87, pp. 19–32.
- [18] Sule, D. R.(2001), Logistics of facility location and allocation. CRC Press. New York Basel : Marcel Dekker, Inc.
- [19] Tai, H. H. and Hwang, C. C.(2005), "Analysis of hub port choice for container trunk lines in East Asia", Journal of the Eastern Asia Society for Transportation Studies, Vol. 6, pp. 907–919.
- [20] Talley, W. K.(2011). The Blackwell companion to maritime economics(Vol. 13). John Wiley and Sons.
- [21] Tang, Y. W. and Zhan, S. F.(2006), Yangshan Deep-water Seaport and the Construction of International Shipping Center in Shanghai [J]. World Regional Studies, 1.
- [22] Tran, N. K.(2011), "Studying port selection on liner routes: An approach from logistics perspective", Research in Transportation Economics, Vol. 32, pp. 39–53.
- [23] Yeo, K. T. and Song, D. W.(2003), "An evaluation of container ports in China and Korea with the analytic hierarchy process", Journal of the Eastern Asia Society for Transportation Studies, Vol. 5, pp. 726–741.
- [24] Zavadskas, E. K., Turskis, Z. and Bagočius, V.(2015),
 "Multi-criteria selection of a deep-water port in the Eastern Baltic Sea", Applied Soft Computing, Vol. 26, pp. 180–192.

Received 09 February 2021 Revised 02 March 2021 Accepted 22 March 2021