International Journal of Fuzzy Logic and Intelligent Systems Vol. 14, No. 4, December 2014, pp. 288-294 http://dx.doi.org/10.5391/IJFIS.2014.14.4.288

# Utilization of Planned Routes and Dead Reckoning Positions to Improve Situation Awareness at Sea

## Joo-Sung Kim, Jung Sik Jeong, and Gyei-Kark Park

Department of Maritime Transportation System, Mokpo National Maritime University, Mokpo, Korea

## Abstract

Understanding a ship's present position has been one of the most important tasks during a ship's voyage, in both ancient and modern times. Particularly, a ship's dead reckoning (DR) has been used for predicting traffic situations and collision avoidance actions. However, the current system that uses the traditional method of calculating DR employs the received position and speed data only. Therefore, it is not applicable for predicting navigation within the harbor limits, owing to the frequent changes in the ship's course and speed in this region. In this study, planned routes were applied for improving the reliability of the proposed system and predicting the traffic patterns in advance. The proposed method of determining the dead reckoning position (DRP) uses not only the ships' received data but also the navigational patterns and tracking data in harbor limits. The Mercator sailing formulas were used for calculating the ships' DRPs and planned routes. The data on the traffic patterns were collected from the automatic identification system and analyzed using MATLAB. Two randomly chosen ships were analyzed for simulating their tracks and comparing the DR method during the timeframes of the ships' movement. The proposed method of calculating DR, combined with the information on planned routes and DRPs, is expected to contribute towards improving the decision-making abilities of operators.

**Keywords:** Vessel traffic service, Dead reckoning position, Mercator sailing, Planned route, Decision making support system, Analysis of traffic pattern

Revised : Nov. 13, 2014 Accepted: Nov. 20, 2014

Received: Sept. 21, 2014

ljfis

Correspondence to: Jung Sik Jeong (jsjeong@mmu.ac.kr) ©The Korean Institute of Intelligent Systems

© This is an Open Access article distributed under the terms of the Creative Commons Attribution Non-Commercial License (http://creativecommons.org/licenses/ by-nc/3.0/) which permits unrestricted noncommercial use, distribution, and reproduction in any medium, provided the original work is properly cited.

# 1. Introduction

The vessel traffic service (VTS) is being used in the major ports and coastal areas across the world for ensuring the safety and reducing the risk of maritime transport, based on Article 36 of the Maritime Safety Act (20), Article 28 of the Open Ports Rules and Regulations, and the IMO RESOLUTION A.857 [1, 2]. All ships are required to be participating in the VTS system and navigating along the designated routes in the VTS areas. At this time, a VTS operator (VTSO) is assigned to provide the ships with proper information on traffic patterns or relevant traffic situations [3-6]. However, such operating methods might involve errors or mistakes made by individual VTSOs because the current VTS operating system cannot display any information regarding the ships' routes or related tracks within harbor limits [2, 7-10]. The

dead reckoning positions (DRPs) in the current operating system might be reliable at open sea where the sailing courses are mostly straight and rarely change, but are unsuitable for sailing within harbor limits, which witness frequent changes in the course and speed [2, 11-13]. In a previous study, Kim et al. [2, 11] tried to enhance the visibility of the DRPs of ships by locating them on their planned routes. They suggested that the main function of VTS activities should be not only providing traffic information but also predicting the traffic situation of every ship in advance, and that it might happen in the near future. In this study, the DRPs of ships were calculated using the Mercator sailing method and displayed on their planned routes or tracks, based on the data received in real time. The traffic patterns and navigational behaviors of the ships were acquired from the navigational data collected from the automatic identification system (AIS) and analyzed using MATLAB. Geo-referenced navigation and Mercator sailing formulas were used for constructing the sailing routes or passages of the ships. The planned routes were applied to the DRP calculations for increasing the reliability of the DRPs. Two randomly chosen ships were simulated for verifying the reliability of the proposed DRP calculations.

## 2. Dead Reckoning Position

Dead reckoning (DR) is the process of determining and predicting a body's present and future positions, respectively, by projecting the course and speed of its movement from its known past and present positions, respectively [14, 15]. The position determined through the above process is known as the DRP. The use of DR will vary with the type of system used as the primary plotting method. The electronic charts display and information system allows the display of a ship's heading projected to a future position.

The variables in Figure 1 are defined as follows: m, meridional difference; l, difference of latitude; D, distance; C, course; p, departure; DLo, difference of longitude; L, latitude; and  $\lambda$ , longitude.

A ship's DRP can be obtained by using Mercator sailing calculations. If the ship sails from  $A(L_1, \lambda_1)$  to  $Z(L_2, \lambda_2)$  at C degrees over D miles, its DRP can be solved graphically on a Mercator chart. The following Mercator sailing formulas can be used for deriving the mathematical solution for the DRP:

$$\tan C = \frac{Dlo}{m} \text{ and } DLo = m \tan C [14]$$
(1)

After solving for course angle using the Mercator sailing

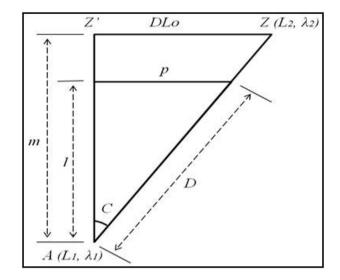


Figure 1. Fundamental concept of mercator sailing formula [6].

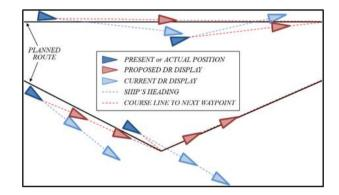


Figure 2. Ship's dead reckoning (DR) with planned route.

formula, the distance can be obtained using the plane sailing formula, as follows:

$$D = l \sec C [14] \tag{2}$$

In these formulas, the given values are  $A(L_1, \lambda_1)$ , C, and D. According to Figure 1 and Eqs. (1) and (2), the target point  $Z(L_2, \lambda_2)$  can be explained as follows:

$$L_1 + D \cos C = L_2,$$
  

$$M_2 - M_1 = m,$$
(3)  
and  $\lambda_1 + m \tan C = \lambda_2$ 

However, the above DRP calculations might be useful only in the open sea where changes in the courses of movement and speeds of ships are rare.

As shown in Figure 2, the above formulas are unreliable

when ships are within harbor limits, because of the errors that result from frequent changes in their courses and speeds. Additionally, a ship's actual positions follow the next waypoint when it deviates from the original planned route because its tracks converge on the next waypoint.

#### 3. Application of Planned Route

#### 3.1 Method of Calculating DRP for Planned Route

If a ship's present position is defined as  $WP_1(L_1, \lambda_1)$ , the reference point  $WP_1$  is considered as the starting point of a leg that consists of the coming waypoints,  $WP_2, WP_3, \ldots$ , and  $WP_n(L_n, \lambda_n)$ . The total distance from  $WP_1$  to  $WP_n$  is the aggregate of each distance between the waypoints, expressed as follow:

$$D_{TOTAL} = D_{12} + D_{23} + D_{34} + \dots + D_{(n-1)n}$$
(4)

Meanwhile, the DRP at certain minutes  $Z_m$  can be located on a line between the waypoints  $WP_n(L_n, \lambda_n)$  and  $WP_{n+1}(L_{n+1}, \lambda_{n+1})$ . At this time, the distance covered over certain minutes  $D_{1m}$  is greater than that over  $D_{1n}$  but smaller than that over  $D_{1(n+1)}$  ( $D_{1n} < D_{1m} < D_{1(n+1)}$ ). Therefore, the distance from  $WP_n$  to  $Z_m$  can be derived by subtracting the distance from the present position  $WP_1$  to  $WP_n$ , from the total distance, as follows:

$$D_{nm} = D_{1m} - D_{1n} (5)$$

As shown in Figure 3, the DRP at certain minutes  $Z_m$  can be located on the rhumb line  $\overline{WP_nWP_{n+1}}$ . Hence, the value of  $Z_m$  can be obtained using the Eqs. (1) and (2) when the ship's course  $C_n$  from the waypoint  $WP_n$  and its distance covered  $D_{nm}$  are known [11, 12]. In these formulas, the given values are  $WP_1(L_1, \lambda_1), WP_2, WP_3, \ldots, WP_n(L_n, \lambda_n), C_n$ , and  $D_{nm} (= D_{1m} - D_{1n})$ . Thus, the target point  $DR_m(L_m, \lambda_m)$ can be obtained as follows:

$$L_n + l = L_m,$$
  

$$m = M_m - M_n,$$
(6)  
and  $\lambda_n + DLo = \lambda_m$ 

Using these calculations and concepts, each traffic situation can be prioritized and predicted in advance, with displayed diagrams. This facilitates early identification and prevention of dangerous traffic situations.

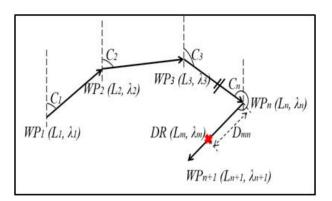


Figure 3. Proposed method of dead reckoning (DR) position calculation [11, 12].

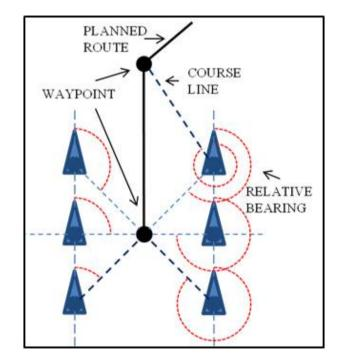


Figure 4. Waypoint tracing procedures.

#### 3.2 Route Tracing

As the distance between each pier and the anchorage is usually small owing to the narrowness in the harbor limits, it is possible for a ship that commenced sailing in the harbor limits to have more than one reference waypoint. Therefore, pointing at the correct reference waypoint is extremely important for determining an appropriate planned route, for the purpose of applying the proposed DRP calculations and prediction systems.

As shown in Figure 4, the reference waypoints of a ship are determined once it commences its maneuvering. The procedures for determining the waypoints are as follows:

- 1) Search and select the nearest waypoint based on the distance between the present position and the waypoint.
- 2) Calculate the relative bearing with the selected waypoint.
- Judge as "true" or "false" based on the below processes
   (θ : Relative bearing with the selected waypoint):
  - a. True: Refer to the nearest waypoint.  $(000^{\circ} \le \theta \le 090^{\circ} \text{ or } 270^{\circ} \le \theta \le 360^{\circ})$
  - b. False: Find the next waypoint
    - $(090^{\circ} \le \theta \le 270^{\circ})$
- 4) Apply and create an optimal route.

## 4. Analysis of Traffic Routes

The development of a plan for a voyage or passage, and the close and continuous monitoring of a ship's progress and position during the execution of such a plan are important for the safety of life at sea, safety and efficiency of navigation, and protection of the marine environment. All information relevant to the contemplated voyage or passage should be considered, including the following factors [16]:

- 1) Conditions, states of the vessel, stability and equipment
- 2) Limitations, permissible draught, and restrictions
- 3) Special characteristics of the cargo, stowage, and securing on board
- 4) Provision of a competent and well-rested crew
- 5) Requirements for up-to-date certificates and documents
- Appropriate scale, accurate and up-to-date charts, relevant permanent or temporary notices to mariners, and existing radio navigational warnings
- Accurate sailing directions and lists of lights and radio aids available for navigation
- 8) Any relevant up-to-date additional information

However, acquiring all the above information is virtually impossible in shore sides or VTS centers. Furthermore, the navigational patterns in the harbor limits are decided by restricted external factors such as local rules and regulations, designated passages, unexpected navigational environments at the port, and other hydrographical, hydrological, and meteorological elements. Therefore, a past ship's tracking data were used in this study for recreating the planned routes.

The VTSOs receive the ships' voyage reports that outline their every move, and adjust their traffic situations in advance

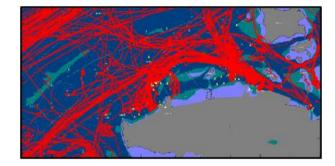


Figure 5. Analysis of ships' traffic patterns.

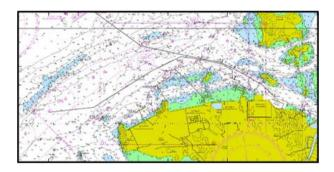


Figure 6. Ships' planned routes recreated on paper chart K357.

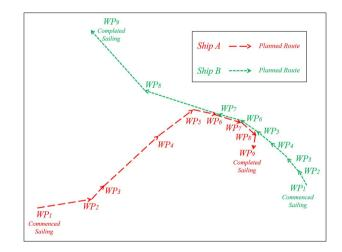


Figure 7. Recreated planned routes of ships A and B.

by providing proper information by means of predicting the ships' movements, traffic routes, and encountering situations. However, these tasks involve not only heavy workload or stress but also carry the risk of misjudgment by individual VTSOs. Because the DR process is mostly executed based on the situation awareness of an individual VTSO, more accurate routing data are required for predicting the encountering traffic situation in advance [2, 11].

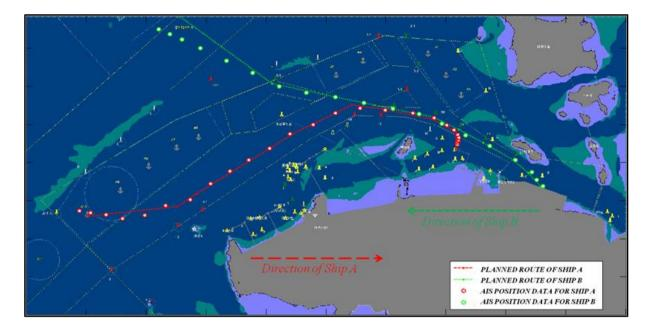


Figure 8. Ships' planned routes with position data.

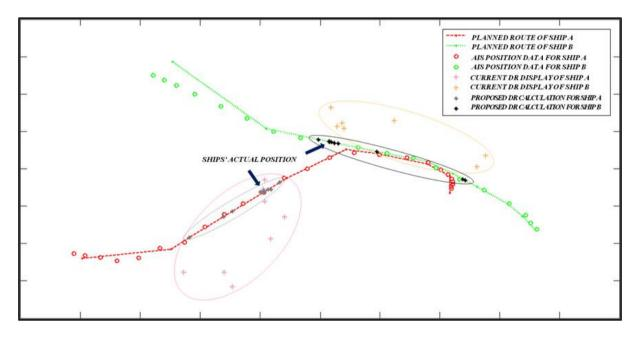


Figure 9. Comparison between traditional and proposed dead reckoning positions.

Figure 5 shows the result of the analysis of traffic patterns using the accumulated AIS track data on the Daesan harbor limits during the day. This analysis was conducted for recreating the planned route from the point of commencement of a ship's sailing to the point of completion within harbor limits. The planned routes designed for two ships, named Ship A and Ship B, can be seen in Figures 6 and 7. The passage planning was conducted based on geo-referenced navigation with the help of qualified ship deck officers and VTSOs.

# 5. Simulation

The position data and dynamic information on the ships A and B were collected from the AIS. These data were plotted on a

chart every three minutes, as shown in Figure 8.

The coordinates of the calculated DRPs were plotted on the chart every three minutes from the time of commencement of the ships' sailing, based on the track data available for them. The results of the comparisons between the current operating system and the proposed calculation method are shown in Figure 9.

In the proposed calculation method, the DRP coordinates of ships A and B are distributed evenly on the lines of the planned routes. In contrast, huge differences were noticed between the positions before and after the altering courses or changing speeds, determined using traditional DRP calculations. If the ships' tracks do not deviate from the original planned routes, the DRPs would be located on the rhumb line of the planned routes. The coordinates of the actual target positions were seen to be closer than those obtained from the current system. The proposed DRP calculations can, therefore, reduce the errors of the present system substantially. In the event of the ship deviating from the initial planned routes (as a result of collision-avoidance actions etc.), a new passage or track will be created through waypoint tracing. The newly created course will converge with the original route or the next waypoint because this course will be heading to the next waypoint.

## 6. Conclusions

Simulation was performed to validate the proposed DRP calculations and the proposed method. The data were compared with the calculations obtained using traditional method, for the purpose of verifying the proposed method's reliability. The simulation revealed that recreation of reliable planned routes is one of the most important tasks in the utilizations of DRPs and prediction systems. Through simulation, this study demonstrated that the proposed DRP calculation method is more reliable than the traditional ones. The proposed method is expected to contribute towards improving the ability of the VTSOs and sailors in predicting the multilateral encountering traffic situations in harbor limits. Henceforth, this method needs to be developed further, along with the other available methods for diverse ships, through big data processing of various elements such as planned routes, sizes, types, and traffic patterns of various ships over a time period. Another meaningful area of research would be analyzing the traffic characteristics of ships under similar conditions on marine fields. The accumulated and categorized data can be then applied to other similar types of ships or marine conditions.

## Acknowledgments

This research was a part of the project titled, "Development of Intelligent Technology for Marine Accident Protection & Salvage," funded by the Ministry of Oceans and Fisheries.

# **Conflict of Interest**

No potential conflict of interest relevant to this article was reported.

## References

- International Maritime Organization, *Guidelines for Vessel Traffic Services*. RESOLUTION A.857(20), 1997. Available http://www.imo.org/blast/blastDataHelper.asp? data\_id=22637&filename=A857(20).pdf
- [2] J. S. Kim, J. S. Jeong, and G. K. Park, "Prediction table for marine traffic for vessel traffic service based on cognitive work analysis," *International Journal of Fuzzy Logic and Intelligent Systems*, vol. 13, no. 4, pp. 315-323, Dec. 2013. http://dx.doi.org/10.5391/IJFIS.2013.13.4.315
- [3] K. I. Kim, J. S. Jeong, and G. K. Park, "Assessment of external force acting on ship using big data in maritime traffic," *Journal of Korean Institute of Intelligent Systems*, vol. 23, no. 5, pp. 379-384, Oct. 2013. http://dx.doi.org/ 10.5391/JKIIS.2013.23.5.379
- [4] E. K. Kim, J. S. Jeong, G. K. Park, and N. K. Im, "Characteristics of ship movements in a fairway," *International Journal of Fuzzy Logic and Intelligent Systems*, vol. 12, no. 4, pp. 285-289, Dec. 2012. http://dx.doi.org/10.5391/ IJFIS.2012.12.4.285
- [5] T. Hong, "Development of a system for transmitting a navigator's intention for safe navigation," *International Journal of Fuzzy Logic and Intelligent Systems*, vol. 14, no. 2, pp. 130-135, Jun. 2014. http://dx.doi.org/10.5391/ IJFIS.2014.14.2.130
- [6] D. Y. Kim, G. K. Park, and H. Y. Kim, "A study on the ship information fusion with AIS and ARPA radar using by blackboard system," *Journal of Korean Institute of Intelligent Systems*, vol. 24, no. 1, pp. 16-21, Feb. 2014. http://dx.doi.org/10.5391/JKIIS.2014.24.1.016
- [7] K. I. Kim, J. S. Jeong, and G. K. Park, "A study on the development of ship's passage risk assessment simulator,"

Journal of Korean Institute of Intelligent Systems, vol. 23, no. 3, pp. 220-225, Jun. 2013. http://dx.doi.org/10.5391/ JKIIS.2013.23.3.220

- [8] D. G. Kim, J. S. Jeong, and G. K. Park, "A study on ship collision avoidance algorithm by COLREG," *Journal of Korean Institute of Intelligent Systems*, vol. 21, no. 3, pp. 290-295, Jun. 2011. http://dx.doi.org/10.5391/JKIIS.2011. 21.3.290
- [9] D. Y. Kim, M. R. Yi, and G. K. Park, "FuzzyES for environmental risk assessment of ship navigation," *Journal of Korean Institute of Intelligent Systems*, vol. 20, no. 4, pp. 541-547, Aug. 2010. http://dx.doi.org/10.5391/JKIIS. 2010.20.4.541
- [10] J. S. Jeong, K. I. Kim, and G. K. Park, "A quantitative collision probability analysis in port waterway," *Journal* of Korean Institute of Intelligent Systems, vol. 22, no. 3, pp. 373-378, Jun. 2012. http://dx.doi.org/10.5391/JKIIS. 2012.22.3.373
- [11] J. S. Kim, J. S. Jeong, and G. K. Park, "Application of planned routes and dead reckoning positions for supporting decision-making of vessel traffic services," in *Proceedings of the International Symposium on Advanced Intelligent Maritime Safety and Technology*, Mokpo, Korea, May, 2014, pp. 121-124.
- [12] J. S. Kim, J. S. Jeong, and G. K. Park, "Utilization of planned routes for improving situation awareness of marine traffic," in *Proceedings of the Korean Institute of Intelligent Systems*, Busan, Korea, April, 2014, pp. 47-48.
- [13] J. S. Kim, J. S. Jeong, G. K. Park, Y. H. Kim, and G. S. Kim, "Supporting tools for decision-making of vessel traffic service operator using ships planned routes," in *Proceedings of the Korean Institute of Navigation and Port Research*, Busan, Korea, June, 2014, pp. 287-289.
- [14] N. Bowditch and U. S. National Geospatial-Intelligence Agency, *The American Practical Navigator*, New York, NY: Skyhorse, 2013.
- [15] Y. J. Yun and S. H. Jeon, *Geographical Navigation*, Busan, Korea: Korea Maritime and Ocean University Press, 2005.
- [16] International Maritime Organization, Guidelines for Voyage Planning. RESOLUTION A.893(21), 1999. Available http://www.imo.org/blast/blastDataHelper.asp?data\_ id=24282&filename=893(21).PDF



**Joo-Sung Kim** is a Ph.D. candidate in International Maritime Transportation Sciences at Mokpo National Maritime University in Korea, and a VTSO at Daesan VTS Center in Korea. His research interests include maritime traffic engineering, ship collision avoid-

ance, maritime information and communication network. He received his B.S. degree in Nautical Science from Mokpo National Maritime University in Korea in 2004 and his M.S. degree in International Maritime Transportation Sciences from Mokpo National Maritime University in Korea in 2014. His research areas include intelligent system, fuzzy system, human factors engineering, work analysis, vessel traffic services, maritime transportation system, etc.

E-mail: jskim81@korea.kr



**Jung Sik Jeong** is a professor in the Department of International Maritime Transportation Sciences at Mokpo National Maritime University in Korea. His research interests include intelligent system, fuzzy system, in-

telligent navigation control system and maritime information. He received his B.S. degree in Nautical Science from Korea Maritime University in 1987, his M.S. degree in Communication and Electronic Engineering from Korea Maritime University in 1993, and his Ph.D. degree in Electrical and Electronic Engineering from Tokyo Institute of Technology in 2001. He worked at Korea Telecom at 1996. His research areas include maritime traffic engineering, ship collision avoidance, maritime information and communication network, etc. E-mail: jsjeong@mmu.ac.kr



**Gyei-Kark Park** is a professor in the Department of International Maritime Transportation Sciences at Mokpo National Maritime University in Korea. He is the president of Korea Institute of Intelligent Systems (KIIS)

and vice president of Korean Association of Shipping and Logistics. His research interests include intelligent system, fuzzy system, intelligent navigation control system and maritime information. He received his B.S. degree in Nautical Science from Korea Maritime University in 1982 and his Ph.D. degree in Electrical and Electronic Engineering from Tokyo Institute of Technology in 1993. His research areas include intelligent system in marine industry, intelligent navigation control system, machine learning based on linguistic instruction, port economics, transportation and logistics system, etc. E-mail: gkpark@mmu.ac.kr