A Study on the Strategic NSDI Model for Developing Countries based on Korean Experiences

한국의 경험을 통한 개발도상국 NSDI 전략적 구축 모델에 관한 연구

Eun Hyung Kim

김은형*

요 약 본 논문은 한국의 NSDI(National Spatial Data Infrastructure) 구축경험에 비추어, 개발도상국의 전략적인 NSDI 구축모델을 제시하고자 하였다. 1950년 한국전쟁 이래, 매우 짧은 기간 동안 원조수혜국에서 원조공여국으로 눈부신 경제성장을 이끌어낸 한국의 NSDI 구축경험은 개발도상국에게 시사하는 바가 크다. 따라서 연구방법으로 한국에서 NSDI 구축관련 경험이 있는 전문가의견 조사 및 한국 NSDI관련문헌조사를 수행하였다. 본 논문은 관련 문헌조사를 통해 SDI(Spatial Data Infrastructure)에 대한 개념 및 이론적 고찰을 수행하고, 이론적 고찰을 배경으로, SDI의 6개 구성요소 관점에서 전문가조사결과 등의 시사점을 모았으며. 개발도상국을 위한 NSDI 전략적 구축 모델로 구성된다. 본 논문의 핵심인 구축모델은(1) NSDI 구현전략: 지리데이터, GIS능력배양, 지리정보 플랫폼, 파트너쉽을 통한 비용효율적인 지리정보관리의 4가지 관점, (2) 3단계에 걸친 주요 NSDI 세부 역할과 활동들, (3) 성공적인 NSDI구축을 위한 조화로운 추진방법으로 구성된다.

키워드: 개발도상국, 공간정보기반, 국가공간정보기반 구축모델, 국가공간정보기반 전략, 조화된 NSDI추진방법

Abstract This study aims to establish a strategic NSDI (National Spatial Data Infrastructure) model for developing countries based on good practices in the Republic of Korea. The Republic of Korea is a unique country in the world, which has become a developed country from a recipient of international aid since the Korean War in 1950. The rapid economic growth can be mostly attributed to the IT technologies and the Republic of Korea's NSDI efforts as a good practice could provide useful lessons for developing countries. This study consists of theoretical reviews, interviews of Korean NSDI experts, analysis for lessons learned, a summary of the lessons in terms of Six NSDI components and finally a strategic NSDI model for developing countries. The NSDI model is structured by (1) implementation strategies suggested for geospatial data, capacity building, geospatial platform, and cost-effective management with partnership, (2) a roadmap of important NSDI tasks and activities, and finally, (3) a harmonized approach for successful NSDI implementation.

Keywords: Developing countries, SDI, NSDI implementation model, NSDI strategies, Harmonized NSDI approach

1. Introduction

After several decades of NSDI(National Spatial Data Infrastructure) trials and errors in the developed countries, many lessons can suggest shortcut strategies for developing countries in their implementations of NSDI - technologies, policies, standards, and human resources necessary to acquire, process, store, distribute and improve utilization of spatial data.

The Republic of Korea became a developed country from a developing country* in the shortest period. The experience from the two different status can form a unique characteristic for the Korean NSDI and contribute to improvement of building NSDI in developing countries. It can be assumed that advanced IT and GIS technologies have contributed quite much to the rapid economic growth in Korea. World Bank selected the Korean NSDI as a good practice and intended to learn lessons to have a shortcut strategy for better investment in developing countries.

This study begins with theoretical reviews, using interviews of the Korean NSDI experts and related NSDI documents. Analysis of lessons learned and SWOT analysis are conducted as a basis for the

[†] This study was supported by the World Bank in 2010.

^{*} Eun Hyung Kim, Professor, Landscape Architecture, Gachon University. ehkim1@gachon.ac.kr

strategic model later. Lessons are summarized in six NSDI components: framework data, standard, access and metadata, human resources and law/institution, technology, and partnership. From these efforts a strategic NSDI model is established as follows: (1) implementation strategies, (2) a roadmap of important tasks and activities, and (3) a harmonized approach for successful NSDI implementation.

2. Theoretical Review

2.1 Concepts of SDI

According to the Global Spatial Data Infrastructure Association Cookbook (Nebert, 2004), the term Spatial Data Infrastructure (SDI) is often used to denote the relevant base collection of technologies, policies and institutional arrangements that facilitate the availability of and access to spatial data.[15] Rajabifard (2002) describes SDI as an enabling platform based on dynamic, hierarchic concept with the aim of facilitating and coordinating the exchange and sharing spatial information between different stakeholders [17]. SDI, as a minimum infrastructure, includes applications, standards, technology and institutional governance necessary for effective and efficient spatial data and services management within or across organizations.

As seen in the previous definitions, the concept of SDI is different within various contexts of political, social, administrative and technical environments; however, its ultimate objectives are to promote economic development, stimulate better government and foster

*Developing countries are, in general, countries that have not achieved a significant degree of industrialization relative to their populations, and have, in most cases, a medium to low standard of living. environmental sustainability [12].

SDIs provide the framework for optimization of the creation, maintenance and distribution of geographic information at different organization levels (e.g., regional, national, or global level) and involve both public and private institutions. SDI is fundamentally about facilitation and coordination of exchange and sharing spatial data, services and other resources between stakeholders in the spatial community.

These definitions of SDI can be applicable in the Republic of Korea's NSDI, and Choi et.al(2009) has also defined in a Korean perspective that SDI is the framework for the optimization of creation, maintenance and distribution of geographic information including all of the logical and physical platform for spatial data, standard, access, policy, human resources and technologies [1].

2.2 Components of SDI

SDI components used by the U.S. Federal Geographic Data Committee include technologies, policies, standards, human resources, and related activities necessary to acquire, process, distribute, use, maintain, and preserve spatial data[6]. Coleman and McLaughlin(1998) define components of SDI as sources of spatial data, database and metadata, data networks, technology, institutional arrangement, policies and standards and end-users[2]. Rajabifard (2002) asserts that data, people, standards, policy and access network are included in SDI[18].

Among the various definitions and components of SDI that are mentioned above, six components are chosen for the Korean NSDI: framework data, metadata & access (clearinghouse), standards, technology, human, resources, law/institution and partnership to support GIS applications and industries (Figure 1).

2.3 SDI Hierarchy

An SDI hierarchy is made up of inter-connected SDIs at corporate, local, state/provincial, national, regional (multi-national) and global levels (Figure 2). Rajabifard (2002) explains that SDI hierarchy creates an environment in which decision-makers at any level can draw on data from other levels. The necessary themes, scales, currency and coverage of the data depend on different levels of SDI hierarchy [17].

The development of a country is measured with statistical indexes such as income per capita (per person) (gross domestic product), life expectancy, the rate of literacy (ignoring reading addiction), et cetera. For example, the World Bank classifies countries into four income groups. These are set each year on July 1. Economies were divided according to 2011 GNI per capita using the following ranges of income: Low income countries had GNI per capita of US\$1,026 or less. Lower middle income countries had GNI per capita between US\$1,026 and US\$4,036. Upper middle income countries had GNI per capita between US\$1,036 and US\$12,476. High income countries had GNI above US\$12,476. The World Bank classifies all low- and middle-income countries as developing but notes, [4]

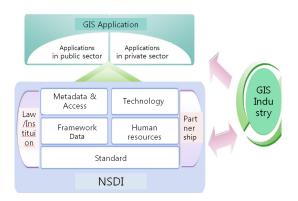


Figure 1. The Korean NSDI Components (MLTM, 2010)[14]

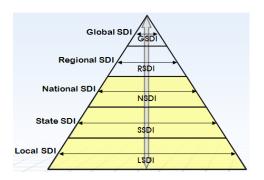


Figure 2. SDI hierarchy[18]

Korean SDI Hierarchy

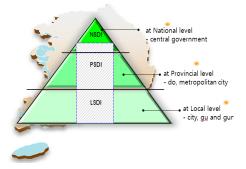


Figure 3. The Korean NSDI hierarchy

In the SDI hierarchy, the SDI at a national level has stronger relationships and plays a significant role in building SDI in other levels. Thus, the Korean NSDI should be taken into consideration in the SDI hierarchy, in which vertical and horizontal relationships are interconnected (Figure 3). The Republic of Korea's NSDI hierarchy allows different levels of SDIs to connect vertically and horizontally. For an example of

vertical interconnection, spatial data such as topographic maps are integrated, covering different scales. GIS applications at a national level are also vertically connected with those at a local level, such as UPIS(Urban Planning Information System), Underground Facilities Management Systems. Horizontally, the six NSDI components mentioned are interrelated at each level including a national, a provincial, and a local level. Lastly, harmonization of both vertical and horizontal partnership in the SDI hierarchy is a key component for successful SDI.

2.4 Evolution of SDI

Loenen(2009) retrospects that the focus of SDIs has moved from data orientation in the 1990s to process orientation in the late 1990s-2005 towards service-oriented SDIs exemplified by the INSPIRE directive in Europe and the spatially enabling government initiative in Australia [11].

The evolutionary trends are summarized by Masser (2005), as follows[13]:

- From a product to a process model,
- From formulation to implementation
- From data producers to data users
- From database creation to data sharing
- From centralized to decentralized structures
- From coordination to governance
- From single to multi-level participation
- From existing to new organizational structures

In the Korean NSDI, most of the evolutionary trends mentioned are included. For example, in the 1st phase of NSDI, there is a focus on data creation and production of dataset such as digital topographic and thematic maps, but later in the 2nd and 3rd phases more efforts were made on data sharing [14].

For the future SDI evolution toward the information/knowledge society, the Korean NSDI can evolve as suggested in the 4th-phase National GIS Master Plan (2010-2015)(Table 1.).

3. Analysis for the Lessons Learned

To analyze lessons learned experts' interview and

Table 1. Evolutionary characteristics in the 4th Phase the Korean NSDI (Source: MLTM, 2010)[14]

	Present	Future				
IT Environment	Digital	Ubiquitous				
Type of Information	2D. Static 3D. Dv					
Subject	Supply-Driven	Demand-Driven				
Types of Business	Individual	Cooperative				
Data policy	Close, Limited	Open Policy				
Information Domain	Stand alone	Linkage · Integration				

Table 2. Six SDI components and eleven issues

Six components of SDI	Eleven issues in current Korean SDI situation			
data	data sets issue			
standard	standards issue			
access and metadata	access issue			
human resources, law/institution	policy issues, legislation, organizational issues, and education/research issues			
technology	software and network services issues			
partnership funding, international is evaluation				

SWOT analysis were conducted. Before getting into the analysis, 11 issues are identified to describe the current Korean NSDI situation: policy issues, legislation, organizational issues, funding, data sets, standards, software and network services, access issues, international issues, evaluation and education/research (The World Bank provided most of the issues to investigate.). The issues are combined into six SDI components mentioned earlier: (framework) data, standard, access and metadata, human resources and law/institution, technology and partnership. Six components of NSDI are derived from the 4th NGIS Master Plan (Table 2.) to accommodate the eleven issues to describe the Korean NSDI better.

3.1 Interview with Korean GIS Experts

The Korean GIS experts' interview was conducted to figure out proper NSDI strategies for developing

countries. Twenty Korean GIS experts with more than 10 years of the NSDI experience in the public and private sector provided useful answers to the following questions:

- What is the best achievement in the Korean NSDI?
- Many experts selected digital topographic maps at a 1/1,000 scale, covering most of the cities in Korea. For the data component of SDI, high quality digital maps on large scale have driven the success of the Korean NSDI.
- Because a large amount of budget is required to acquire highly accurate data, partnership and funding policy, and the role of driving forces become important. The Korean central government played a critical role to lead the National GIS projects with local governments and other public organizations.
- 2) What are obstacles and problems in building NSDI?
- Dual investments on base maps in various applications at the beginning of the NSDI were obstacles in building NSDI. In addition, many GIS experts chose the inefficient system for NSDI standards as one of problems that impede the Korean NSDI.
- At the beginning, for example, the dual investments have been inevitable to map common underground facilities because a base map of each organization was different from each other. Due to the lack of standardization and comprehensive guidance for the base map, integration of spatial data from various organizations became problematic and delayed. When underground facilities are mapped together without any guidance, it is evident that more expenses will be needed for correction.
- 3) What are the best practices in the Korean NSDI?
- Good SDI characteristics are evaluated for wider usability and applications in central and local governments, and the following good practices were selected:
 - · National Integrated (Spatial) Information System

(NIIS)

- · NGII(National Geographic Information Institute)
- · Statistical Geographic Information Service
- · Korea Forest GIS Service
- · Seoul Metropolitan City
- · Daegu Metropolitan City
- 4) What might be SWOT factors for developing countries?
- The factors and results of the SWOT analysis are summarized in 3.2 Analysis of SWOT.
- 5) How can SDI be built in developing countries efficiently?
- Establishing priorities and strategies for SDI in developing countries would be more important for success than implementing each NSDI component. The NSDI action plan including core projects, driving forces and related budgets, legislations, and GIS education and capacity building, would be in a strategically higher position than the other components of SDI.

3.2 Analysis of SWOT

From the perspective of developing countries, SWOT Analysis can be useful to derive implementation strategies for the NSDI model later. From the interviews of GIS experts, the SWOT factors are identified for developing countries as follows (Table 3):

The SWOT matrix above could help draw strategic directions and identify tasks and activities for efficient NSDI implementation later.

Critical success factors, based on above SWOT analysis, the S-O strategy, S-T Strategy, S-T Strategy and S-T Strategy are identified as follows (Table 4):

3.3 Lessons Learned

Based on the previous results of the interview and SWOT analysis, the Korean NSDI lessons can be summarized in terms of six components mentioned.

3.3.1 Data

It is important to have a harmonized concept for spatial data quality in different communities such as surveying and GIS. From the surveyors' perspective, accuracy is most important for data production, but

Table 3. SWOT factors

Strengths	Weakness		
Easier to accommodate new technologies Even with a conflict of an old paper system and a new digital system, any desirable GIS applications can be built from scratch. Prevention of the unnecessary data Minimization of trial and error, based on lessons learned from the advanced countries	Weakness Weak national IT infrastructure Insufficient budgets Poor human resources Misunderstanding or lack of technological expertise No SDI legislations, and no institutional organizational arrangements Lack of awareness of the benefits at a higher decision making level		
 Adoption of advanced GIS applications 			
Opportunities	Threats		
International competitiveness on data building Creation of new labor markets International Funds for NSDI projects	and usability		

Table 4. Critical Success Factors

	Opportunities	Threats
Strengths	S-O Strategies for building geospatial data and information using international funds and new technologies, focus	S-T Strategies • for establishing competitive geospatial platform providing discovery, access,
	on a product-based strategic model	of geospatial data, information and service.
Weakness	W-O Strategies • for capacity building by education of both GIS technological expertise and mind	

GIS users can have a quite different requirement for various usages and applications. Bridging the gap between formal institutional data quality and informal quality for business is important. For example, using digital ortho-photo or satellite image or new efficient measurement technologies are more recommended for the beginners of NSDI than highly accurate, expensive topographic maps by traditional surveying methods.

Data updating should be considered at the beginning of building data to prevent duplicated investment later.

For rapid return on investment, selection of map at the proper scale and early decision on the data building method are to be considered.

3.3.2 Standard

Standards should necessarily be considered from the beginning of the NSDI implementation. Two hierarchical standards have been developed for the Korean NSDI: KS(Korean Standards) as a national standard and TTA(Telecommunications Technology Association) standard as an organizational one. Vertically consistent standard management is important and profiling from a higher level of standard is a recommended method.

Many NSDI projects have been implemented without knowing the importance of the standards at the beginning and can raise the issue of interoperability and integration in the NSDI projects later.

3.3.3 Access & Metadata

Online and offline data distribution network are both necessary for successful SDI. Geospatial One Stop Portal for access service and linkage with e-government portal is a useful component of NSDI. For data sharing and distribution through the Portal, metadata and data catalogue are required.

The use of geospatial web technologies with VGI (Volunteered Geographic Information) concept can extend collection and access of spatial data and enrich user communities [3][5].

3.3.4 Technology

Even with development of GIS technologies through the 3 phases, the Korean NSDI could not replace adoption of imported foreign technologies as much as expected. Ubiquitous technologies in Korea could have had the competitiveness to attack a niche market but those could not ne used for real applications. It might be plausible to have our own technologies for the NSDI implementation but that is not sometimes a practical approach, especially at the beginning stage of the NSDI. Wider use of open source technologies is recommended for future GIS applications.

Therefore, developing new geospatial technologies is less recommended for developing countries.

3.3.5 Human resources, and law/institution

Because government officials have less GIS expertise and experiences, the direction of NSDI can be inconsistent. GIS experts need to be in a geospatial policy-making level such as a GIO (Geographic Information Officer) in the USA.

Competitions between GIS and surveying community can cause unhealthy NSDI development. Usually surveyor's law has been more substantial and applicable to existing businesses than geospatial information laws and regulations in reality. Accuracy has prevailed over fitness for use. Accurate data production takes much longer than expected for GIS applications and NSDI development.

In the three-phase NSDI master plan, each phase proposed different visions. The vision needs to be consistent as long as the plan goes.

Practical regulations for local governments are required for NSDI. A clear role definition of the central and local governments is critical.

Evaluation of the NSDI components is mandatory for the next phase master plan.

3.3.6 Partnership

Strong government leadership and organizational partnership are important. Due to lack of organizational collaboration, an important decision for NSDI standards requiring consensus from many organizations, for example, can be delayed. To keep a more powerful organizational partnership, stronger reorganization efforts of driving forces and practical regulations are required but it is usually not accomplished. For example, a chairperson of "National Spatial Data Committee" would be the President, who can provide more powerful leadership than the MOLIT (Ministry

of Land, Infrastructure, and Transport) in Korea. A more powerful leadership enables increase of cooperations and collaborations with other governmental organizations and agencies.

4. A Strategic NSDI Model for Developing Countries

The strategic NSDI Model consists of implementation strategies, roadmap of NSDI tasks and activities, and harmonized NSDI approach.

4.1 Implementation Strategies for Developing Countries

Based on the previous critical success factors, strategies are suggested in terms of geospatial data, capacity building, geospatial platforms, and cost-effective management with partnership. Those strategies can be applied at a national and a local level.

Given various political, economic and cultural circumstances in developing countries, findings of this study can have different implications for different countries. However, the first top priority might be given to the efficient creation of geospatial data.

4.1.1 Strategies for geospatial data

Digital topographic maps at 1/1,000 scale covering most of the cities and at 1/5,000 for the entire country have greatly contributed as a high-quality basemap to the Korean NSDI. Building the digital topographic map database is, however, an expensive task covering a relatively long period of time [16]. Considering current technologies for data collection, strategies for geospatial data for developing countries can be different from the Korean experience. For example, Openstreetmap is way ahead a wiki-style VGI map using various mapping technologies including remote mapping and sketching over aerial imagery with GPS unit [7]. It can be an economical way to build a base map quickly without encountering the delays inevitably associated with the conventional base map creation.

In addition, Korean experiences with various NSDI projects, building and maintaining geospatial data are evenly important for sharing and using data later. In

this context, it is required to make the data more interoperable for later use. Thus, to build and share geospatial data, information and service efficiently, standardization is a prerequisite for a successful NSDI.

In regards of the issue of budget constraint, the co-funding partnership in building national topographic maps by central and local governments in Korea is a good practice for developing countries.

4.1.2 Strategies for capacity building

Because of poor human resources in developing countries, strategies for capacity building are another high priority. SDIs seem to be most successful when the use of local and national geographic information assets is maximized. Capacity should necessarily be built in person to maximize SDI potentials. This is particularly important in developing countries where the implementation of SDI initiatives is often dependent on a limited number of staff with necessary geographic information management skills. It must also be recognized that capacity building (including GIS education) is needed more at a local level than at a central one because central government officials tend to be more administrative and local ones need to be more technical and skillful for their works.

4.1.3 Strategies for geospatial platforms

Without enabling access platforms and appropriate metadata services to find useful information, it is unlikely that a SDI will be able to achieve its overarching objective of promoting greater use of geographic information. There is also a practical reason the development of metadata services should be given a high priority in the implementation of a SDI: they can be developed relatively quickly and inexpensively. In this respect those can be regarded as a potential quick winner which demonstrates tangible benefits for the participants in SDI development. In recent years the development of geospatial portals has opened up new possibilities for metadata and application services. As its name suggests, geospatial portals can be seen as gateways to geographic information resources. These portals also allow users and providers to share the contents and create a consensus.

4.1.4 Strategies for cost-effective management with strong leadership and partnership

As seen in the Korean NSDI, a strong national NSDI leadership by the central government is a strategically important drive for successful SDI implementation at the beginning. This topdown approach is also needed for SDI in developing countries. "National Spatial Data

Committee" in Korea played a critical role as an interagency committee, in coordinating matters concerning national spatial data policy to promote the coordinated development, use, sharing and dissemination of geospatial data and services.

Legislations for the NSDI at a national and regulations at a local level also are required for an efficient partnership [8].

Table 5. A roadmap for tasks and activities at a national level

Strategies	SDI components	The 1s	t phase	The 2nd	d phase	The 3rd phase
Strategies for geospatial data	Technology	Arrangements of National Geodetic controls				
	Data	Building of fundamental spatial data and topological map				
			Topography, boundaries of roads/railways, etc.	Cadastral Administrative boundaries	Facilities, structures	Hydro-graphy, boundaries of rivers
				Updating and Management of topological map		
	Standard	Standard for digital topological map	Standard for fundamental spatial data			
Strategies for GI capacity	Human resource	Project for GIS capacity building				
building			Offline GIS expert education			
				On-line GIS education		
Strategies for cost-effective management of GI with partnership	Law/Institution	NSDI* Plan for the 1st phase	GIS legislation	NSDI Plan for the 2nd phase		NSDI Plan for the 3rd phase
			and institutional arrangements			
Strategies for GI portal enabling access platforms	Access and metadata		Pilot project for National spatial clearing house	National spatial clearing house	GIS portal for public access	
	Standard		Developments of standards for exchange of spatial data	Development of GIS metadata standard		

^{*}NSDI: National Spatial Data Infrastructure

Table 6. A roadmap for tasks and activities at a local level

	SDI					
Strategies	components	The 1s	t phase	The 2n	d phase	The 3rd phase
Strategies for	Technology	Arrangements of				
geospatial data		Local Geodetic				
		controls				
	Data	Building of				
		digital				
		topographic map				
				Updating and		
				Management of		
				digital topographic map		
				Project for		
				underground		
				facility map and		
				thematic map		
	Standard			Guidelines for		
				digital water,		
				sewage map		
	Human resource	Project for GIS				
capacity		capacity				
building		building				
			GIS education			
				On-line GIS		
				education		
Strategies for	Law/Institution	LSDI** Plan for		LSDI Plan for		LSDI Plan for
cost-effective		the 1st phase at		the 2nd phase at		the 3rd phase at
management of partnership		a local level		a local level		a local level
partitership			Regulation on			
			data			
Strategies for	Access and		management, etc			0 1 2 2
geospatial	metadata				Local GIS portal	Completion of the MOU with
platforms				SDW*** Project	Linking to	private portal
P 2				SD W Troject	National spatial	for the public
					clearing house	service
	Standard			Guideline for		
1						

^{**}LSDI: Local Spatia Data Infrastructure, ***SDW: Spatial Data Warehouse

4.2 Roadmap of Important NSDI Tasks and Activities

As mentioned before, SDI evolves and has its own history. Based on the lessons learned, it is possible to extract important tasks and activities for successful NSDI implementation. For the strategic model, SDI tasks and activities for developing countries should be prioritized in terms of trials and errors in the Korean NSDI history and lessons learned, and can be presented on a roadmap. The roadmap has two dimensions: six NSDI components and three phases of NSDI to display the SDI tasks and activities. Two different kinds of roadmaps are presented for a national(NSDI) and a local(LSDI, Local Spatial Data Infrastructure) level(see Table 5, and 6). Although situations and environments are different in developing countries, the roadmap for SDI tasks and activities would be a good reference for "what and when to do". The two tables do not have an exhaustive list of tasks and activities but those can be milestones for developing countries.

4.3 Harmonized Approach for NSDI Implementation

At the beginning stage of NSDI, the topdown approach plays a more critical role than a bottom-up approach useful in the later stage of NSDI. Both approaches should be integrated in harmony as time goes on. As seen in Figure 3. SDI hierarchy, local SDIs are actual implementations of NSDI and the sum of those draws an overall picture of NSDI. "Planning globally and implementing locally" requires a balanced approach for the hierarchies.

In this context, as a strategic NSDI model for developing countries, a harmonization model of topdown and bottom-up approach can provide a good solution eventually (Figure 4).

Reflecting a new paradigm shift from a traditional GIS to cloud-based geospatial apps, more bottom-up approach is needed for the future.

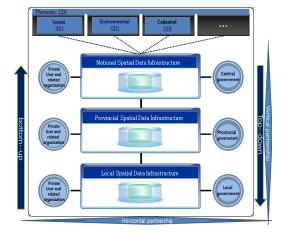


Figure 4. Harmonization model of SDI - a strategic SDI model for developing countries

5. Conclusion

This study suggests a strategic NSDI model for developing countries based on the Republic of Korea's lessons. As far as administrative barriers between the public organizations exist, trials and errors are likely to happen all the time. Hopefully, this model can help reduce any mistakes in the future NSDI

implementation.

As a conclusion for developing countries, four points are chosen to exemplify Korean experiences as follows: (1) data harmonization and integration, (2) standards harmonization for data, access platforms and technology, (3) public-private partnership, and (4) legal/institutional/organizational policy arrangements.

Firstly, master and action plans for the two different levels (national and local) and implementing phases should be harmonized to prioritize the tasks and activities such as data building, sharing, dissemination and utilization. For the SDI in developing countries, strategies mentioned for geospatial data, and activities based data harmonization and integration would be a top priority.

Secondly, it might be important to achieve standard harmonization across hierarchical levels of SDI in developing countries. For example, based on a standardized topographic dataset at a national level, guidelines for water and sewage map at a local level can be developed. Additional guidelines for data harmonization and integration, access platforms and technologies can be other important tasks to be done.

Third, in regards to the public-private partnership, capacity building driven by the partnership can be a good practice. Concept of three Cs(Cooperation, Communication, Coordination) has to be emphasized for wider range of partnerships.

Lastly, legal/institutional/organizational policy arrangements should be considered for the harmonization model in Figure 4. Wider participation of SDI stakeholders from the public and private sector, and from a national and a local level, and cooperative organizations such as "National Spatial Data Committee" in Korea, or FGDC (Federal Geographic Data Committee) in the USA can play an essential role. To realize NSDI policies, laws and institutional regulations should be

established and would be helpful for budget struggle and to keep consistency.

Above all, a strong leadership, a broad and deep perspective, and never-fading passion in driving forces are fundamental elements for the successful NSDI implementation in developing countries.

References

- [1] Choi, B. M; et al. 2009 Establishment of Korean Spatial Data Infrastructure Model and Study of Globalization Strategy, KRIHS.
- [2] Coleman, D. J; McLaughlin, J. 1998, Defining global geospatial data infrastructure (GGDI): components, stakeholders and interfaces, Goematica, 52(2):129-144.
- [3] Goodchild, M. F. 2007, Citizens as sensors: the world of volunteered geography, NCGIA VGI Workshop.
- [4] http://en.wikipedia.org/
- [5] http://nationalmap.gov/TheNationalMapCorps/
- [6] http://www.fgdc.gov
- [7] http://www.openstreetmap.org
- [8] Kim, E. H. 2005, Comparative Study on Advanced NSDIs for the future NSDI Implementation in Korea, The journal of geographic information system association of Korea, 13(4):381-391.
- [9] Kim, E. H. 2008, The Prescriptive NSDI Model, The journal of geographic information system association of Korea, 16(4):499-511.

- [10] KRIHS. 2007, Strategies of NSDI in Preparation for Paradigm Shift in Geospatial Information.
- [11] Loenen, B. van; et al(ed). 2009, SDI Convergence: Research, Emerging Trends, and Critical Assessment, NCG Nederlandse Commissie voor Geodesie Netherlands Geodetic Commission.
- [12] Masser, I. 1998, The first generation of national geographic information strategies, in Proceedings of Selected Conference Papers of the Third Global Spatial Data Infrastructure Conference, Canberra, Australia.
- [13] Masser, I. 2005, GIS Worlds: creating spatial data infrastructures, Redlands: ESRI Press
- [14] MLTM. 2010, The 4th-phase National GIS Comprehensive implementation plan.
- [15] Nebert, D. D. 2004, Global Spatial Data Infrastructure Association Cookbook http://www.gsdi.org/gsdi cookbookGSDI.
- [16] NGII. 2010, Study on digital topological map at 1:2500 scale.
- [17] Rajabifard, A; Feeney, M. E; Williamson, I. P. 2002, Directions for the Future of SDI Development, International Journal of Applied Earth Observation and Geoinformation, 4(1)11-22.
- [18] Rajabifard, A; et al. 2002, Developing Spatial Data Infrastructures: From concept to reality.

논문접수: 2013.10.16 수 정 일: 2013.11.27

심사완료 : 2013.12.03